19/5211N LAND SOUTH OF MONKS LANE AND WEST OF CHESTER ROAD ACTON



REV. AMENDMENT BY: DATE

A Updates made on masterplan MS 28.08.19
B Updates made based on masterplan MS 25.09.19

C ANNOTATION UPDATED MC 30.09.2019 D Boundaries Amended as MS 06.11.2019 HB sketch

SITE BOUNDARY



Brooks Murray ArchitectsThe Arts Building, Morris Place, N4 3JG
+44 (0)2077399955 admin@brooksmurray.com



TURNBERRY CONSULTING

JOB:

ACTON CHESHIRE

PROPOSED LOCATION PLAN SCALE:

1:1250 @ A0 / 1:2500@ A2 MAY 2019 STATUS: FULL PLANNING

DRAWING NUMBER: REV: ISSUED BY:

1235-101 E MS

USE FIGURED DIMENSIONS ONLY, DO NOT SCALE FROM THIS DRAWING EXCEPT FOR PLANNING PURPOSES. ALL DIMENSIONS MUST BE CHECKED ON SITE ANY INCONSISTENCIES MUST BE REPORTE BACK TO THE ARCHITECT. THIS DRAWING AND ANY DESIGNS MIDICATED THEREON ARE THE COPYRIG OF BROOKS JAUGRAY ARCHITECTS. ALL RIGHTS ARE RESERVED. NO PART OF THIS WORK MAY BE PRODUCED WITHOUT PRIOR PERMISSI

REV. AMENDMENT BY: DATE

A Updates made on masterplan MS 28.08.19

B ANNOTATION UPDATED MC 30.09.2019

C Ownership Boundary Amended as MS 06.11.2019

HB sketch

SITE BOUNDARY

OWNERSHIP BOUNDARY

N

Brooks Murray Architects
The Arts Building, Morris Place, N4 3JG
+44 (0)2077399955 admin@brooksmurray.com

brooks

TURNBERRY CONSULTING

JOB:
ACTON

CHESHIRE

DRAWING TITLE:

EXISTING SITE PLAN

SCALE:
1:500 @ A0 / 1:1000@ A2

JUL 2019

STATUS:

FULL PLANNING

DRAWING NUMBER: REV: ISSUED BY:

1235-011 C MS



USE FIGURED DIMENSIONS ONLY. DO NOT SCALE FROM THIS DRAWING EXCEPT FOR PLANNING PURPOSES. ALL DIMENSIONS MUST BE CHECKED ON SITE ANY INCONSISTENCIES MUST BE REPORTED BACK TO THE ARCHITECT. THIS DRAWING AND ANY DESIGNS INDICATED THEREON ARE THE COPYRIGHT OF BROOKS JIMENSY ARCHITECTS.

PURPOSES ALL DIMENSIONS MIST BE CHECKED ON SITE ANY MISCONSISTENCIES MUST BE BACK TO THE ARCHITECT. THIS DRAWING AND ANY DESIGNS INDICATED THEREON ARE THE OF BROOKS JAMPANY ARCHITECTS.

OF BROOKS JAMPANY ARCHITECTS.

OF THIS WORK MAY BE PRODUCED WITHOUT PRIOR IN WORK MAY BE PRODUCED WITHOUT PRIOR IN WEITHING FROM BROOKS JAMPANY ARCHITECTS. PLANNING STAGE DRAWINGS SHOULD IN FOR CONSTRUCTION.

REV. AMENDMENT

BY:

B Updates made on masterplan MC 10.09.2019
C Updates made on masterplan MC 12.09.2019
D Updates made on masterplan MS 16.09.19

E Updates made on masterplan MS 25.09.19
F ANNOTATION UPDATED MC 30.09.2019
G Ownership Boundary Amended as HB sketch
H Changes to layout following Council feedback
J Further changes following call with Turnberry
K Minor amendments to road layout JS 26.08.2020

SITE BOUNDARY

OWNERSHIP BOUNDARY



Brooks Murray Architects
The Arts Building, Morris Place, N4 3JG
+44 (0)2077399955 admin@brooksmurray.com



CLIENT:
TURNBERRY CONSULTING
JOB:

ACTON
CHESHIRE

DRAWING TITLE:

PROPOSED SITE PLAN

FULL PLANNING

1:500 @ A0 / 1:1000@ A2

DATE:
September 2019

STATUS:

DRAWING NUMBER: REV: ISSUED BY: 1235-102 K MS

E ANNOTATION UPDATED MC 30.09.2019

F Base masterplan updated PF 22.09.2020



0 10 20m



CLIENT:
TURNBERRY CONSULTING
JOB:

ACTON
CHESHIRE

DRAWING TITLE:
PROPOSED ILLUSTRATIVE

MASTERPLAN

SCALE:
1:500 @ A0 / 1:1000@ A2

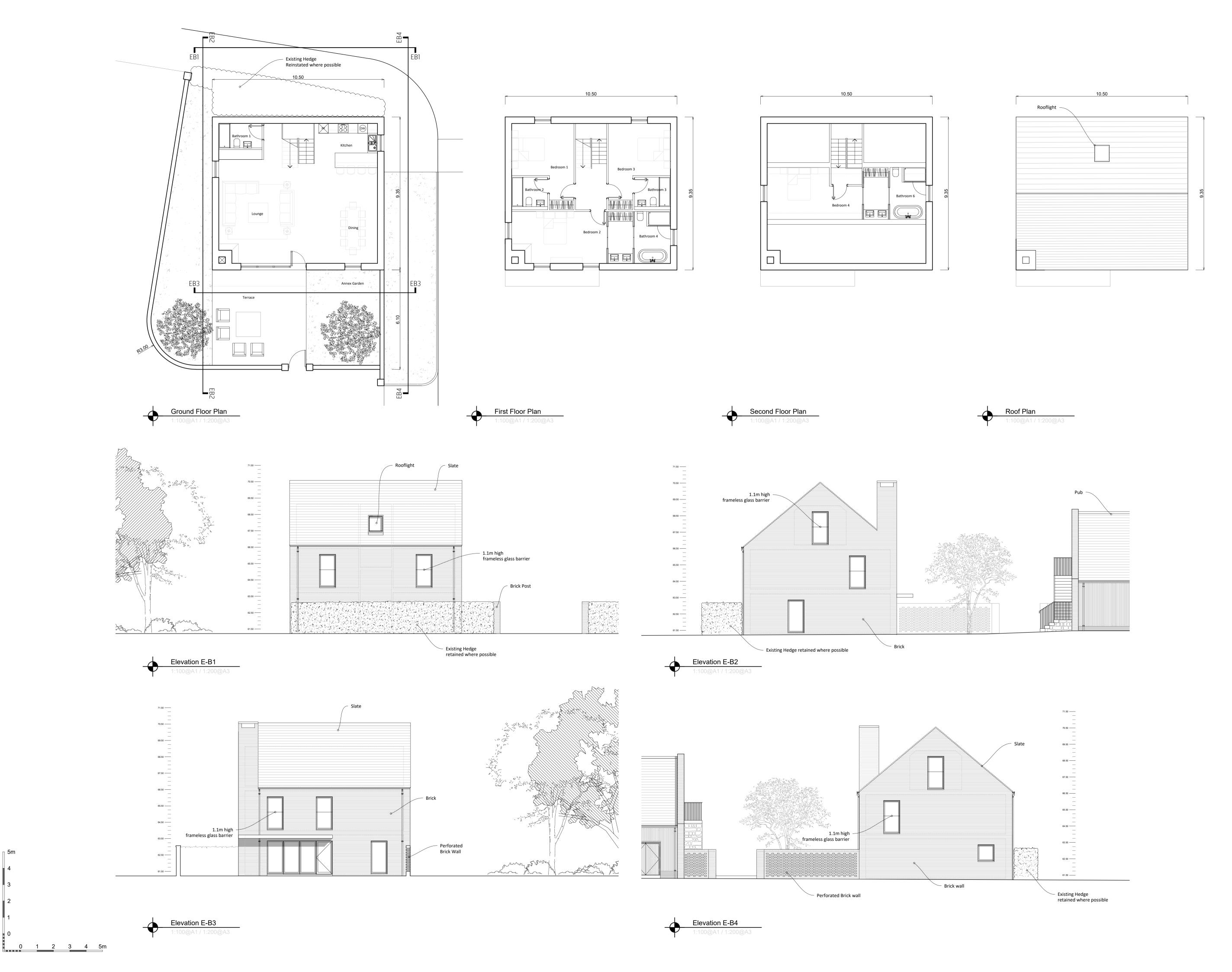
DATE:
MAY 2019

STATUS:

STATUS:
FULL PLANNING

DRAWING NUMBER: REV: ISSUED BY:
1235-100 F MS





 \bigcap^{N}

Brooks Murray Architects
The Arts Building, Morris Place, N4 3JG

prooks murra

CLIENT:
TURNBERRY CONSULTING
JOB:

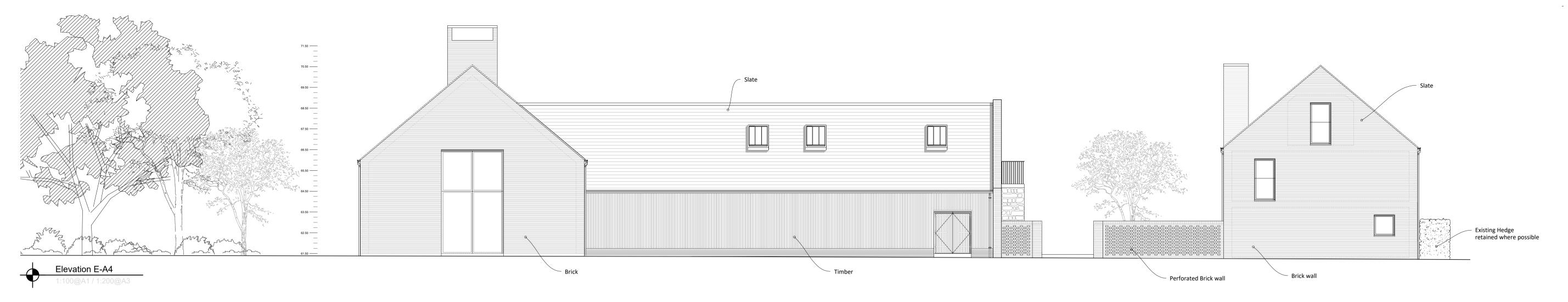
ACTON CHESHIRE

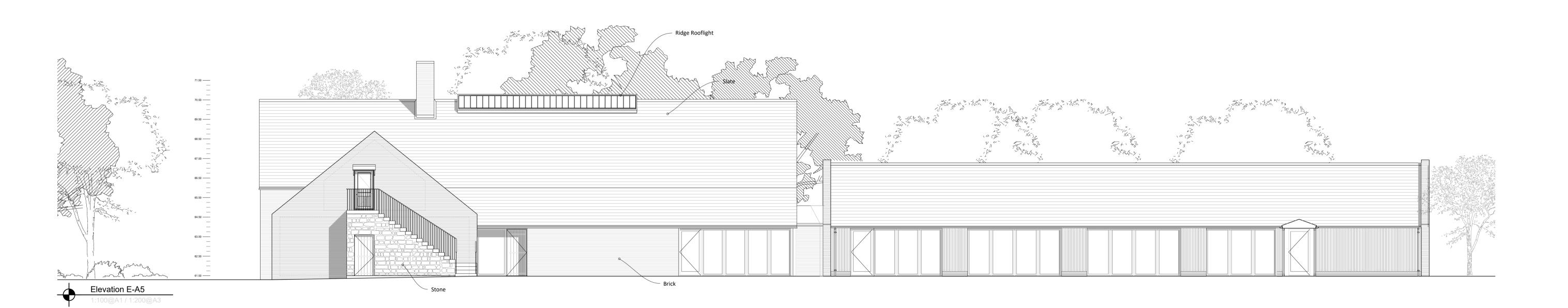
DRAWING TITLE:
ANNEX PLANS AND ELEVATIONS
CONCEPT LAYOUT

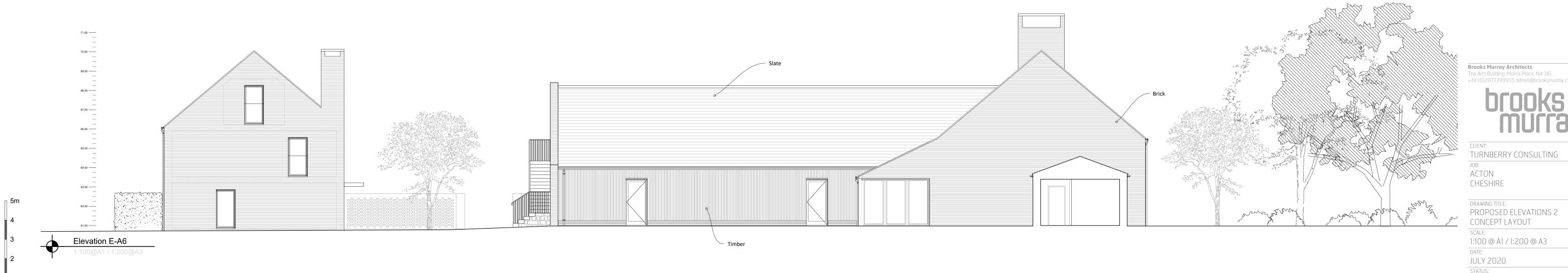
SCALE: 1:100 @ A1 / 1:200 @ A3 DATE:

SEPTEMBER 2020
STATUS:

DRAWING NUMBER: REV: ISSUED BY: 1235 - 453 FF







0 1 2 3 4 5m

Brooks Murray Architects The Arts Building, Morris Place, N4 3JG

DRAWING TITLE:
PROPOSED ELEVATIONS 2
CONCEPT LAYOUT

SCALE:
1:100 @ A1 / 1:200 @ A3

DATE:
JULY 2020
STATUS:

DRAWING NUMBER: REV: ISSUED BY: 1235 - 455 FF





Visuals prepared in collaboration with Conica Studio. For illustrative purposes only.

Brooks Murray Architects
The Arts Building, Morris Place, N4 3JG

TURNBERRY CONSULTING

JOB: ACTON CHESHIRE

CW5 8LE

DRAWING TITLE:

ILLUSTRATIVE VIEW 01

SCALE:

DATE:
OCT 2019
STATUS:
FULL PLANNING

DRAWING NUMBER: 1235 - 903 A MS

Aerial view looking south towards the development – portraying the relationship between existing and proposed architecture and environment, and the rural and settlement transitions along the site edge.